

# The first Forecasters Handbook for West Africa

Article

**Accepted Version** 

Cornforth, R. ORCID: https://orcid.org/0000-0003-4379-9556, Parker, D. J., Diop-Kane, M., Fink, A. H., Lafore, J.-P., Laing, A., Afiesimama, E., Caughey, J., Diongue-Niang, A., Hamza, I., Harou, A., Kassimou, A., Lamb, P., Lamptey, B., Mumba, Z., Nnodu, I., Omotosho, J., Palmer, S., Parrish, P., Razafindrakoto, L.-G., Thiaw, W., Thorncroft, C. and Tompkins, A. (2019) The first Forecasters Handbook for West Africa. Bulletin of the American Meteorological Society, 100 (11). pp. 2343-2351. ISSN 1520-0477 doi: https://doi.org/10.1175/RAMS-D-16-0273.1 Available.at

https://doi.org/10.1175/BAMS-D-16-0273.1 Available at https://centaur.reading.ac.uk/67542/

It is advisable to refer to the publisher's version if you intend to cite from the work. See <u>Guidance on citing</u>.

To link to this article DOI: http://dx.doi.org/10.1175/BAMS-D-16-0273.1

Publisher: American Meteorological Society

All outputs in CentAUR are protected by Intellectual Property Rights law, including copyright law. Copyright and IPR is retained by the creators or other copyright holders. Terms and conditions for use of this material are defined in the <a href="End User Agreement">End User Agreement</a>.



## www.reading.ac.uk/centaur

## **CentAUR**

Central Archive at the University of Reading Reading's research outputs online

1

The First Forecasters' Handbook for West Africa

2 An Article for the Bulletin of the American Meteorological Society 3 4 Rosalind Cornforth\*, Douglas J. Parker, Mariane Diop-Kane, Andreas H. Fink, Jean-5 Philippe Lafore, Arlene Laing, Ernest Afiesimama, Jim Caughey, Aida Diongue-Niang, 6 Abdou Kassimou, Peter Lamb<sup>†</sup>, Benjamin Lamptey, Zilore Mumba, Ifeanyi Nnodu, Jerome 7 Omotosho, Steve Palmer, Patrick Parrish, Leon-Guy Razafindrakoto, Wassila Thiaw, Chris 8 Thorncroft and Adrian Tompkins. 9 10 AFFILIATIONS: \*CORNFORTH—Walker Institute, University of Reading, Reading, United 11 Kingdom; PARKER— School of Earth and Environment, University of Leeds, Leeds, 12 United Kingdom; DIOP-KANE—Agence Nationale de l'Aviation Civile et de la Météorologie du Sénégal (ANACIM), Dakar, Senegal; FINK— Institute of Meteorology and Climate 13 14 Research, Karlsruhe Institute for Technology, Karlsruhe, Germany; LAFORE—Météo 15 France and CNRS, Avenue Gaspard Coriolis, 31057 Toulouse, France; LAING— Cooperative Institute for Research in the Atmosphere (CIRA), Colorado State University, 16 17 Fort Collins, Colorado, USA; AFIESIMAMA—Nigerian Meteorological Agency (NiMET), Abuja, Nigeria; CAUGHEY—THORPEX International Programme Committee, World 18

- 19 Meteorological Organization, 7 Bis Avenue de la Paix, 1211 GENEVE 10, Switzerland;
- 20 DIONGUE-NIANG—Agence Nationale de l'Aviation Civile et de la Météorologie du
- 21 Sénégal (ANACIM), Dakar, Senegal; KASSIMOU—Direction de la Météorologie Nationale,
- 22 Niamey, Niger; †LAMB [deceased]— Cooperative Institute for Mesoscale Meteorological
- 23 Studies (CIMMS) and School of Meteorology, University of Oklahoma, Norman,
- 24 Oklahoma, USA; LAMPTEY—African Centre of Meteorological Applications for
- 25 Development, Niamey, Niger; MUMBA— Department of Mathematics and Statistics.
- University of Zambia, Zambia; NNODU—Nigerian Meteorological Agency (NIMET), Abuja, 26

	BAMS Article
27	Nigeria; OMOTOSHO—School of Earth and Mineral Sciences, Federal University of
28	Technology, PMB 704, Akure, Ondo State, Nigeria; PARRISH—Training Activities
29	Division, Education and Training Office, World Meteorological Organization, Geneva,
30	Switzerland; RAZAFINDRAKOTO—African Centre of Meteorological Application for
31	Development (ACMAD), 85 Avenue des Ministères, BP:13184, Niamey, Niger; PALMER—
32	Met Office Hadley Centre, Exeter, United Kingdom; THIAW—National Oceanic and
33	Atmospheric Administration (NOAA) Centre for Weather and Climate Prediction, Maryland,
34	USA; THORNCROFT—University at Albany, State University of New York, Albany, New
35	York, USA; TOMPKINS—The Abdus Salam International Centre for Theoretical Physics,
36	Strada Costiera 11, 34014 Trieste, Italy
37	
38	
39	
40	CORRESPONDING AUTHOR: Rosalind Cornforth, Walker Institute, University of
41	Reading, Earley Gate, PO Box 243, Reading, Berks, RG6 6BB
42	E-mail: r.j.cornforth@reading.ac.uk
43	
44	DOI:XXXXX
45	
46	©2018 American Meteorological Society
47	
48	
49	

RΔ	N/S	_ A	rtic	ما

#### 50 Article

#### 52 Capsule

Meteorology of Tropical West Africa: The Forecasters' Handbook is set to change the way forecasters, researchers and students learn about tropical meteorology and will serve to drive demand for new forecasting tools.

#### **Abstract**

Bridging the gap between rapidly moving scientific research and specific forecasting tools, Meteorology of Tropical West Africa: The Forecasters' Handbook, gives unprecedented access to the latest science for the region's forecasters, researchers and students and combines this with pragmatic approaches to forecasting. It is set to change the way tropical meteorology is learned and will serve to drive demand for new forecasting tools. The Handbook builds upon the legacy of the AMMA (African Monsoon Multidisciplinary Analysis) project (www.amma-international.org), making the latest science applicable to forecasting in the region. By bringing together, at the outset, researchers and forecasters from across the region, and linking to applications, user communities and decision-makers, the Forecasters' Handbook provides a template for finding much needed solutions to critical issues such as building resilience to weather hazards and climate change in West Africa.

#### 1. INTRODUCTION

Daily weather patterns directly influence human survival in Africa more so than in any other well-populated continent. Furthermore, West Africa currently exhibits one of the largest population growths on Earth, with many emerging megacities that are prone to

76

77

78

79

80

81

82

83

84

85

86

87

88

89

90

91

92

93

94

95

96

97

98

99

100

101

urban flooding from very intense convective events. Despite this, 24-hour quantitative precipitation forecasts for West Africa often have no additional skill when compared to climatology in operational ensemble forecasts from global numerical weather predication models (Vogel et al. 2018). Indeed, weather forecasting and "nowcasting" for the region has in recent years fallen behind relative to other parts of the world. To advance the scientific understanding of the weather and climate of West Africa, and its human interactions, AMMA, the African Monsoon Multidisciplinary Analysis (Redelsperger et al. 2006. Polcher et al. 2011 and Lebel et al. 2011) was launched in the spring of 2002 with funding from France (in 2002), the UK (in 2004) and the European Commission and the US (in 2005). It was the largest program of research into the African environment and climate ever attempted. An overarching goal of the project was to ensure that the multidisciplinary research was effectively integrated with prediction and decision-making activity and AMMA has thus been deeply rooted in the realities of operational methods in the region (Fink et al. 2011). Part of AMMA's legacy was the activation of a remarkable community of researchers and forecasters from Africa and around the world. By continuing to work together, this community has since produced a landmark document, describing the state-of-the-art in weather prediction for tropical and subtropical West Africa, and updating forecasting techniques. The Forecasters' Handbook utilizes the new weather and climate research from AMMA, and makes this applicable to forecasting. Through its sponsorship by the World Meteorological Organization, and its publication as a textbook in 2017, the methods and tools will be made available to the operational prediction community in West Africa, to early-career researchers, to summer school participants such as those with the Ewiem Nimdie (Tompkins et al. 2012; Danuor et al; 2011), started in AMMA, as well as to future generations of undergraduate and Ph.D. students of Meteorology and related fields from all over the globe.

102

103

104

105

106

107

108

109

110

111

112

113

114

115

116

117

118

119

120

121

122

123

124

125

126

#### 2. KEY ELEMENTS

Our overall aim in developing the Handbook was to synthesize the latest knowledge of African meteorology with operational tools and methodologies for improving weather forecasting in West Africa. One specific objective was to transfer new insights into the dynamics of West African weather systems, which emerged from recent international research efforts such as AMMA, into operational forecasting (Polcher et al. 2011; Fink et al. 2011). There is surprisingly little documented text regarding tropical forecasting, and almost nothing written about West African meteorology outside of scientific papers. The Forecasters' Handbook therefore sets out to make optimum use of the rapidly-moving research in this area, and to move African meteorology forwards as quickly as possible. A second objective was to summarize the recent status of understanding of West African weather and climate systems across scales, from planetary to local (see for example Lebel et al. 2010). As a consequence, the Handbook is presented in a textbook style, with each chapter starting with the scientific background, followed by operational methods. A series of case studies provided by Météo-France are also available and updated in the online version (see Table 1), enhancing understanding of the potential application of methods. A third objective was to produce a physical book. The reason for this was that whilst there is a diversity of resources available to forecasters in the region, only a number of National Hydrological and Meteorological Services (NHMS) have access to sophisticated data products and tools in their main forecasting centres (for example, Ghana Meteorological Agency (GMA) - Accra, Ghana; Agence Nationale de l'Aviation Civile et de la Météorologie (ANACIM) – Dakar, Senegal; African Centre of Meteorological Application for Development (ACMAD) - Niamey, Niger), whilst many of the provincial offices work in isolation and without access to the internet. There was, therefore, a real need to create a

traditional, printed handbook to be used as a reference guide that forecasters can refer to when they need to check details of thresholds, or examples of a phenomenon.

To produce the Handbook, formal governance structures were put in place at the outset, in order to generate ownership, provide credibility and build the sustainability of this resource. Key partners to achieve this included ACMAD (the African Centre of Meteorological Application for Development) and the WMO (World Meteorological Organization).

#### Place sidebar 1 here

The Editorial Committee (**Sidebar 1**) provided strategic guidance on the project throughout. It agreed to the Editors, developed the overall structure and content, and approved and invited chapter authors and other consultants.

The Lead Authors were both researchers and forecasters, ensuring the pull-through of the relevant latest content, and were able to involve a wide group of "contributors" for each chapter comprising operational forecasters and other specialists in West African forecasting. A vital piece of the jigsaw was including members of the African Meteorological Services who were able to commit their time, and were fully supported by their organizations.

#### 3. HANDBOOK STRUCTURE

To help build vital capacity, and enable NHMS to develop practical applications from
weather and climate research that can support resilient strategies (Boyd et al. 2013) on the
ground, each chapter in the Handbook is split into two parts:

#### Part 1: Scientific background and literature

#### Part 2: Operational methods

Some chapters also include a final section of "Case studies and learning resources"; additional case studies have been provided in the online support.

This layout means that the Handbook can be used for self-study. We describe pragmatic approaches to forecasting, including for example the plotting of synoptic charts from regional observations, and the computation of stability indices from upper air data. Working together, forecasters and researchers have generated canonical figures for typical synoptic situations, thereby translating the science to specific forecasting tools. The case studies help to close the gap between research and user applications through relevant examples (see **Table 1**), and with this in mind, explicit attention has been given to useful graphical and presentational formats for forecast dissemination.

#### **Table 1: List of Case Studies**

The Handbook has been deliberately designed to provide a logical flow from large scales to the local level, with forecasters in mind as they are working at their posts. A summary of a number of the key themes in each chapter follow below.

The Handbook begins by discussing the **mean climate and seasonal cycle** of West Africa (Chapter 1; see **Fig. 1)** based on new observations made during AMMA including traditional *in-situ* ground and upper-air observations, a state-of-the-art re-analysis, as well as a variety of satellite-derived maps. Focus is on the hydrologic cycle, including clouds, surface, and upper-air circulations, as well as the climatologies of African Easterly Waves.

The complex climate system over West Africa is synthezised in a map and meridional cross section. This builds on the classical four-weather zones concept (see Fig. 1) and Chapter 1 is likely one of the most complete and up-to-date climate references for the West African Monsoon (WAM) region.

Fig. 1. The West African Monsoon (WAM) in July, depicted in (a) a map showing the major climate features, and (b) a north-south cross section between 10°W and 10°E with classical weather zones A-D. Shown are positions of the intertropical discontinuity (ITD, also known as the intertropical front (ITF)), upper-level jet steams (African Easterly Jet, AEJ), tropical easterly jet (TEJ)/ easterly jet (EJ), and subtropical jet (STJ)), the monsoon layer (ML) (as defined by westerly or positive zonal winds), streamlines, clouds, the freezing level (0°C isotherm), isentropes (theta), minimum (Tn), maximum (Tx), mean (T), and dewpoint (Td) temperatures, atmospheric pressure (p), and mean monthly rainfall totals (RR). The weather zones (A-D) denote regions of specific and very different weather across the WAM as described by Hamilton et al. in their 1945 conceptual model.

Discussion of mean climate then flows to **synoptic systems** (Chapter 2) in which many of the convective rainfall events in the West African Monsoon (WAM) are embedded. AMMA has brought about considerable progress in the understanding and modeling of such systems. Prime examples are African Easterly Waves (AEWs) and their diversity, as they appear on daily weather maps. There are many cases where important scientific ideas need to be known by forecasters but are not necessarily coupled to specific forecasting tools. For instance, all forecasters should know about the current understanding of AEWs, but this is not always easily translated into forecast parameters such as rainfall, winds or

visibility. **Fig. 2** is a new, consensus schematic of these various observable parameters and likely relationships. It was forged through many lengthy and animated conversations between researchers and forecasters, exemplifying the transfer of new insights into the dynamics of West African weather systems (e.g. a precipitable water perspective, its relationship with mesoscale convective systems (MCS)), and its translation into operational forecasting). The chapter also discusses tropical-extratropical interactions that are important in the dry and transition seasons. Also included are schematic depictions of the large-scale circulation associated with dry-season precipitation over West Africa linked to low-latitude upper-level disturbances from the extratropics.

Fig. 2. Schematic of the various observable elements of an African Easterly Wave (AEW), and likely relationships between these. The left hand panels show a "normal" situation, as far as this exists, while the right hand panels show common alternatives.

The **deep convective systems** that provide the bulk of the rainfall in West Africa (Chapter 3) range from isolated cells to huge organized Mesoscale Convective Systems (MCSs), with new research from AMMA explaining how they are triggered. The type of convection depends on the ambient profiles of vertical wind shear and humidity distribution. Mid-level dry layers are pivotal in the creation of deep convective density currents, which in turn favor organization and longevity of convection.

Moving through the atmospheric scales as the chapters advance, the phenomena that shape the **local weather** (Chapter 4) are discussed in the next chapter. West Africa is a region where the population is particularly vulnerable to local patterns of precipitation, temperatures and winds, and these fields are also critical for vital sectors such as aviation,

agriculture or healthcare, and thus local weather prediction is particularly important for the forecaster. The chapter brings new research from AMMA into forecasting, such as the dependence of measures of daily max/min temperatures on soil moisture, and new observations of wind-shear in the lower boundary layer. Topics discussed include gravity waves, inertial oscillations, land sea breezes and related cloudiness, winds and convective initiation related to land-surface characteristics, surface energy fluxes, low-level shear, and fog.

A critical forecasting element influencing both synoptic and local conditions in West Africa is **dust** (Chapter 5). This phenomenon is tackled from different perspectives, explaining the physics of dust uplift in different meteorological conditions, and using these ideas to show how certain synoptic conditions can induce dust-generating winds over wide regions, as well as over a number of days. Key thresholds, and observational criteria for forecasting dust and associated visibility are tabulated.

New knowledge about convective storms, local severe weather and dust storms come together in the discussion of **nowcasting** (Chapter 6). In preparing this material, it became apparent that systematic methodologies for nowcasting in West Africa are lacking. A general perspective on nowcasting principles, methods and operational practice are thus given, underpinned with examples from the Americas as well as from West Africa. Despite the current lack of nowcasting know-how, the longevity of the region's MCSs (which can persist and propagate for many hours) gives optimism that nowcasting methods can in the future produce useful alerts and advisories for severe weather. As there are only a few radars that are operational in the region, emphasis is placed on the ways in which nowcasting can exploit satellite remote sensing products. This field is clearly one in which

	Λ Ι	N 4	$\sim$	_	Λ.	rti	_ 1	۱ ـ
н	Δ	NZ	<u> </u>	_	Δ	rti	വ	Δ

more research is needed in the region in order to develop climatologies, conceptual models, case studies and quantitative tools.

AMMA has shown that MCSs and convective activity are modulated not only by synoptic systems like African easterly waves, but also at longer intraseasonal time scales (10-90-day). These sub-seasonal modes of variability are mostly controlled by convectively-coupled equatorial waves, mid-latitude atmospheric intrusions, as well as the Madden-Julian Oscillation (MJO). They influence the onset of the rainy season and have an important impact on agricultural yields in the Sahel. The progress made in **sub-seasonal forecasting** (Chapter 7) emphasizes the skill of weather prediction at lead times of 1-14 days, and that there exists genuine potential in at least week-1 and week-2 forecasts.

Transitioning from subseasonal to **seasonal prediction** timescales (Chapter 8), the Handbook reviews and explains the blend of statistical and numerical methods which are currently used to deliver guidance and advisories in the region. Examples of specific impact-focused seasonal forecasting efforts, in regard to water resources, agriculture and meningitis prediction, are used to illustrate the methods.

The next chapter of the Forecasters'Handbook introduces the reader to all kinds of satellite sensors (Chapter 9), which are an inevitable and growing source of information in a ground and upper-air data sparse region. The lead author also led the COMET online tropical meteorology textbook (https://www.meted.ucar.edu) development and this is reflected in a scholarly review on the use of more classical (e.g., visible, infrared and water vapor images) and advanced (e.g., RGB multi-channel composites, spaceborne microwave and radar products) satellite information.

Clearly, any survey of forecasting methods must address the topic of **numerical weather prediction**, (NWP; Chapter 10): know-how and training in this area is one of the highest demands among West African forecasters, and the field of NWP is moving forward rapidly. The next generation of convection-permitting models may in the near future offer the chance to deliver more reliable local scale predictions. The fundamentals of NWP, including the basic equations solved, the essentials of various parametrization schemes, and the principles of data assimilation and ensemble prediction, and examples of the use of NWP in operational forecasting (Chapter 10), link the material back to questions of synoptic and local prediction, as well as nowcasting.

An exciting development in AMMA was the creation and interpretation of the WASA/F (West African Synthetic Analysis and Forecast: WASA/F; Chapter 11) maps that emerged from the 2006 ground campaign. The maps synthesize the major weather features, such as the monsoon trough, African easterly jet, and the troughs and cyclonic centres associated with African easterly waves (AEW), on an analysis and forecast map, which helps forecasters capture complex weather situations at a glance. The WASA/F maps continue to be produced operationally at ACMAD and CISMF by Météo-France forecasters. The 10 key features that are included in the WASA/F are shown in Fig. 3.

Mindful that the Forecasters' Handbook is both a reference guide and a learning resource, online training materials have been made available in both English and French. This includes the case studies, as well as the ability for users to visualise selected maps and obtain scholarly explanations in both languages (see http://www.umr-cnrm.fr/waf\_handbook\_casestudies). Further to this, the Handbook was fully translated into French, published and made available in July 2018 at the following website: https://laboutique.edpsciences.fr/produit/1038/9782759821808/Meteorologie%20

de%20IAfrique%20de%20IOuest%20tropicale with165 French copies distributed across

West Africa.

#### 4. CHALLENGES

From first inception to completion, the Forecasters' Handbook has taken 10 years of work. The decade has been driven by debate, as much as by a commonly held desire to make a difference; to transfer insight and summarize our mutual understanding for the benefit of future generations. Notable challenges have been in reaching consensus against a background of basic differences of perspective between researchers, NWP providers and bench forecasters, and in sustaining momentum amongst a community of scientists and operational specialists without specific funding for the work.

Basic differences in perspective have been a common theme throughout the project. One example of this was in forecasters' use of 850 hPa charts to locate the depth, northward extension, and organization of monsoon inflow and the presence and locations of vortices and convergence lines. Researchers had neglected this important level, because they had focused on the theoretical dynamics of interactions between waves at the surface and the jet level of 650 hPa. This made clear the importance of making space for dialogue between both researchers and forecasters. At times, both communities displayed conservatism and were unwilling to abandon their accepted ideas and untested methods. For example, researchers were unwilling to accept that AEW troughs are commonly observed by forecasters to tilt downshear, while forecasters were reluctant initially to abandon their use of divergence and convergence fields in rainfall prediction. Another example, came from the realization that fog is a common high-impact phenomenon in the region, for which more research is needed. Indeed, responding to this particular challenge threw into sharp relief the balance that had to be struck between the latest science and

finding pragmatic solutions in often resource poor environments. Ultimately, untested
methods were included in the Handbook, if there was demonstrated success in another
part of the world. An example of this would be the use of the temperature and humidity
data for evaluation of the human impact of extreme temperatures, where the methodology
comes from the USA. This approach ultimately will enable forecasters to perform the
necessary testing for their region.

341

- **5. MOVING FORWARD:** Top 10 suggested research directions
- The closing of this chapter of work from AMMA, inevitably opens the door to the next.
- Together, the community has identified research areas to focus on that are driven by the
- needs of forecast operations and users those with a shorter time horizon for realizing
- improvements in forecasting. These include:
- 1. Better understanding of other African regions coastal regions, central Africa, and
- the Eastern Sahel as a source of intraseasonal variability affecting West Africa;
- 349 2. Further study of the forcing by, and interactions with, midlatitude and equatorial
- waves, and the Indian monsoon;
- 351 3. Extending research to other seasons, in particular spring and the corresponding
- heat waves, and to the pre-onset of the monsoon;
- 4. Coupling with the ocean, in particular cold tongue development and its impact on
- 354 the monsoon;
- 355 5. More attention on radiation processes, clouds and aerosols because these are
- needed to improve models for the region;
- 357 6. More research on maximum and minimum temperatures, and their links to synoptic
- and aerosol environments;
- 359 7. More research into climatology and the dynamics of fog;

- 8. Development of region-specific nowcasting procedures. These must take into account the different observational and model data available, notably the lack of radars and the need to use high frequency geostationary images. A suggested entry point might be through leveraging and collaborating with the European Organisation for the Exploitation of Meteorological Satellites (EUMETSAT) and the COMET Program, part of the University Corporation for Atmospheric Research's (UCAR's) Community Programs (UCP). Both EUMETSAT and COMET have a long record of training through the African Satellite Meteorology Education and Training (ASMET) program;
- 9. Need for more, and better-validated conceptual models, to inform interpretation, nowcasting, and forecast communication. Notably, better synoptic models for the situations leading to extreme rainfall or drought, such as breaking AEWs or dry intrusions;
- 10. Exploitation of (i) convective-scale NWP, and (ii) ensembles, especially at the convective-scale need to deal more in depth with ensemble techniques which are as of yet of modest value for West Africa due to the very poor skill of models in the region.

In addition to the research required going forwards, the Handbook should be embedded into training programs for forecasters in the region. Sustainability would be enhanced through linking these into capacity building activities integrated into the implementation of the Global Framework for Climate Services for the Sahel through country-driven National Action Plans. By having a common reference, it is intended that good practice across the region can be shared, and that future improvements in practice are completed against a common understanding. Plans are already going ahead to use the handbook to support training activities in the l'École Africaine de la Météorologie et de l'Aviation Civile (EAMAC) regional centers at Lagos and Niamey, and in international training, for instance supporting

the World Meteorological Organisation's Severe Weather Forecasting Demonstration

Project (SWFDP) West African program.

Finally, the success of the Handbook project has raised questions around whether similar material can be collected for other areas, such as East Africa. The African Science for Weather Information and Forecasting Techniques, funded in 2017 by the UK's Global Challenge Research Fund (GCRF), will provide resources over a period of 4 years to support training initiatives making use of the Handbook, and will extend the material to the East African region.

393

394

395

396

397

398

399

400

401

402

403

404

405

406

407

408

409

410

385

386

387

388

389

390

391

392

#### 6. TIMELINESS

Given the notable trend emerging in science applications worldwide which increase the emphasis on the need to provide 'climate services' (Lamb et al., 2011), the production of this Handbook ensures that for the first time ever, there is long-term documentation of robust, reliable and up-to-date scientific weather forecasting methods available to the operational prediction community in West Africa. The publication of a French translation of the handbook in 2018 will undoubtedly help to spread its use in the Francophone West African countries. Its preparation has helped to sustain partnerships between forecasters and African researchers. Its legacy includes the sharing of existing good practice made possible in Africa and elsewhere, and the development of new tools, new methods and new data sources for forecaster training and wider meteorological education. Dialogue, ownership and co-development were pioneering elements for overcoming multiple barriers and bringing the Handbook to completion. This co-production approach now underpins the effective delivery of Climate Services not only across West Africa, but across the world. The Handbook provides a means to link the producers (the African weather services) with the user community of decision-takers (for instance aviation, agriculture, industry, humanitarian and development practitioners) and decision-makers (government and policy

makers). Above all, the production of the Forecasters Handbook for West Africa demonstrates that research and forecasting knowledge, held by a dispersed community of people, with different perspectives and priorities, can be brought together effectively to address climate challenges. We can only become truly resilient to changes in climate if we improve our capacity to respond *in partnership*. By bringing together, at the outset, researchers and forecasters from across the region, and linking to applications, user communities, and decision makers, the Forecasters' Handbook provides a template for finding much needed solutions to critical issues such as building resilience to weather hazards and climate change in West Africa.

#### **ACKNOWLEDGEMENTS**

This article is dedicated to the memory of the late Professor Peter Lamb, a great friend to Africa, our much honored and loved colleague, veritable co-author, and founder of RAINWATCH (<a href="www.rainwatch-africa.org">www.rainwatch-africa.org</a>) who contributed so much to the understanding of African climate variability, seasonal forecasting and to educational outreach "to help Africa to help itself" (Tarhule et al. 2009).

The development of the Forecasters' Handbook reported in this paper is an international joint effort arising from the international African Monsoon Multidisciplinary Analysis (AMMA) project. Most of the funding for the supporting workshops hosted in Leeds (October-December 2012) and in Dakar (18-21 March 2013) was provided by NERC, through the AMMA-UK consortium (NERC NE/B505538/1), through the Africa Climate Exchange (AfClix) Knowledge Exchange Fellowship (NERC NE/J50063X/1), the WMO and ACMAD. The authorship of this article represents the steering committee: many other people made substantial contributions to the development of the Handbook. We thank Nicolas Chapelon and Volker Ermet for their considerable technical support in providing

BAMS -- Article --437 diagnostics for the

diagnostics for the case studies and generating figures throughout. We thank Florence

Favot for the development of the "Case Studies" website (http://www.umr-

cnrm.fr/waf\_handbook\_casestudies). We are grateful to ACMAD for participating in the

Dakar workshop, providing their technical expertise, some of the required data, assistance

with the figures, and understanding of NHMS practices. Katiellou Lawan Gaptia and

Moussa Mouhaimouni also kindly helped familiarize us with NHMS operations.

443

444

445

446

447

448

449

442

438

439

440

441

It is also a pleasure to acknowledge the recognition awarded to the Forecasters'

Handbook by the Atmospheric Science Librarians International (ASLI) and receipt of the

2017 ASLI Choice Prize "for bringing together the science of climate, weather and

forecasting that many will reference as they work in and with this important geographical

area", presented at the thirteenth annual ASLI Choice Awards in Austin, TX during the

98th Annual AMS Meeting (see http://www.aslionline.org/wp/2017-asli-choice-awards-

450 winners/).

451

452

453

454

455

456

457

458

Funding and other support we gratefully acknowledge from: ACMAD; AMMA and its

component programs (AMMA-EU, AMMA-UK, AMMA-France, RIPIECSA); WMO;

WWRP/THORPEX; Natural Environment Research Council (NERC); Meteo-France/CNRM

and for their further contribution of €30,000 in 2018 to fund the French publication of the

Forecasters Handbook; UK Met Office; University of Leeds; Walker Institute; University of

Reading, ANACIM; International Centre for Theoretical Physics; Royal Meteorological

Society, the American Meteorological Society and the Royal Society... and the very many

459 contributors to the chapters.

460

461

462

#### **REFERENCES**

Bougeault, P., and Coauthors, 2010: The THORPEX Interactive Grand Global Ensemble.

- Bulletin of the American Meteorological Society, **91**, 1059–1072,
- 464 doi:10.1175/2010BAMS2853.1.
- Boyd, E., R. J. Cornforth, P. J. Lamb, A. Tarhule, M. I. Lele, and A. Brouder, 2013:
- Building resilience to face recurring environmental crisis in African Sahel. *Nature*
- 467 *Publishing Group*, **3**, 631–637, doi:10.1038/nclimate1856.
- http://www.nature.com/doifinder/10.1038/nclimate1856.
- Danuor, S., and Coauthors, 2011: Education in meteorology and climate sciences in West
- 470 Africa. *Atmos. Sci. Lett*, **12**, 155–159, doi:10.1002/asl.326.
- 471 Fink, A. H., and Coauthors, 2011: Operational meteorology in West Africa: observational
- networks, weather analysis and forecasting. *Atmos. Sci. Lett*, **12**, 135–141,
- 473 doi:10.1002/asl.324.
- 474 Lebel, T., and Coauthors, 2010: The AMMA field campaigns: multiscale and
- 475 multidisciplinary observations in the West African region. Q.J.R. Meteorol. Soc, 136, 8–
- 476 33, doi:10.1002/qj.486.
- Lebel, T., and Coauthors, 2011: The AMMA field campaigns: accomplishments and
- 478 lessons learned. *Atmos. Sci. Lett*, **12**, 123–128, doi:10.1002/asl.323.
- Redelsperger, J.-L., C. D. Thorncroft, A. Diedhiou, T. Lebel, D. J. Parker, and J. Polcher,
- 480 2006: African Monsoon Multidisciplinary Analysis: An International Research Project
- and Field Campaign. Bulletin of the American Meteorological Society, 87, 1739–1746.
- Tarhule, A., Z. Saley-Bana, and P. J. Lamb, 2009: Rainwatch: A prototype GIS for rainfall
- 483 monitoring in West Africa. Bulletin of the American Meteorological Society, 90, 1607–
- 484 1614.
- Tompkins, A. M., and Coauthors, 2012: The Ewiem Nimdie Summer School Series in

- 486 Ghana: Capacity Building in Meteorological Education and Research—Lessons
- Learned and Future Prospects. Bulletin of the American Meteorological Society, 93,
- 488 595–601, doi:10.1175/BAMS-D-11-00098.1.
- Vogel, P., P. Knippertz, A. H. Fink, A. Schlueter, and T. Gneiting, 2018: Skill of global raw
- and postprocessed ensemble predictions of rainfall over northern tropical Africa. Wea.
- 491 Forecasting., 33, 369-388, doi:10.1175/WAF-D-17-0127.1.

#### **Sidebar 1**

493	Editorial Committee: Douglas J. Parker (Leeds - Chair); Ernest Afiesimama (NIMET) <sup>1</sup> ;				
494	Jim Caughey (WWRP/THORPEX); Rosalind Cornforth (Walker Institute); Mariane Diop-				
495	Kane (ANACIM); Aida Diongue-Niang (ANACIM); Andreas H. Fink (Karlsruhe); Ibrahima				
496	Hamza (EAMAC); Jean-Philippe Lafore (CNRM / Meteo-France); Arlene Laing (CIRA);				
	Peter Lamb [Deceased] (CIMMS and OU); Benjamin Lamptey (ACMAD); Zilore Mumba				
497	(University of Zambia); Ifeanyi Nnodu (NIMET); Jerome Omotosho (Akure); Steve Palmer				
498	(Met Office); Wassila Thiaw (NCEP); Chris Thorncroft (SUNY); Adrian Tompkins (ICTP)				
499	BOX I				
500					
501					
502	<sup>1</sup> Editorial Committee affiliations: Nigerian Meteorological Agency (NIMET); World Weather Research Programme				
503	(WWRP); The Observing system Research and Predictability Experiment (THORPEX); Agence Nationale de l'Aviation				
504	Civile et de la Météorologie (ANACIM); l'École Africaine de la Météorologie et de l'Aviation Civile (EAMAC);				
505	Cooperative Institute for Mesoscale Meteorological Studies (CIMMS) and School of Meteorology, Oklahoma				
506	University; the African Centre of Meteorological Application for Development (ACMAD); National Centers				
507	for Environmental Prediction (NCEP); State University of New York (SUNY); The Abdus Salam International Centre				
508	for Theoretical Physics (ICTP).				
509					
510					
511					
512					
513					
514					
515					
516					
517					

519 TABLE CAPTION LIST

520 Table 1: List of Case Studies

FIGURE CAPTION LIST

Fig. 1. The West African Monsoon (WAM) in July, depicted in (a) a map showing the major climate features, and (b) a north-south cross section between 10°W and 10°E with classical weather zones A-D. Shown are positions of the intertropical discontinuity (ITD, also known as the intertropical front (ITF)), upper-level jet steams (African Easterly Jet, AEJ), tropical easterly jet (TEJ)/ easterly jet (EJ), and subtropical jet (STJ)), the monsoon layer (ML) (as defined by westerly or positive zonal winds), streamlines, clouds, the freezing level (0°C isotherm), isentropes (theta), minimum (Tn), maximum (Tx), mean (T), and dewpoint (Td) temperatures, atmospheric pressure (p), and mean monthly rainfall totals (RR). The weather zones (A-D) denote regions of specific and very different weather across the WAM as described by Hamilton et al. in their 1945 conceptual model.

Fig. 2. Schematic of the various observable elements of an African Easterly Wave (AEW), and likely relationships between these. The left hand panels show a "normal" situation, as far as this exists, while the right hand panels show common alternatives

543 Map developed in AMMA in 2006, and now used operationally at ACMAD. Ten key 544 features included in the WASA/F are: (1) Inter-tropical Discontinuity (ITD); (2) Heat 545 Low; (3) Subtropical Jet (STJ); (4) Trough from mid-latitude; (5) Tropical Easterly Jet 546 (TEJ); (6) African Easterly Jet (AEJ); (7) Troughs and cyclonic centres associated to

Fig. 3. An example of the West African Synthetic Analysis and Forecast (WASA/F)

African Easterly Waves (AEW); (8) Midlevel dry intrusions; (9) Monsoon Trough

- 548 (MT); and (10) Convective Activity (a) Suppressed Convection, and (b) Convection:
- 549 Isolated, Mesoscale Convective Systems (MCSs) (e.g. Squall Lines(SL)) (for
- 550 operational forecasting)

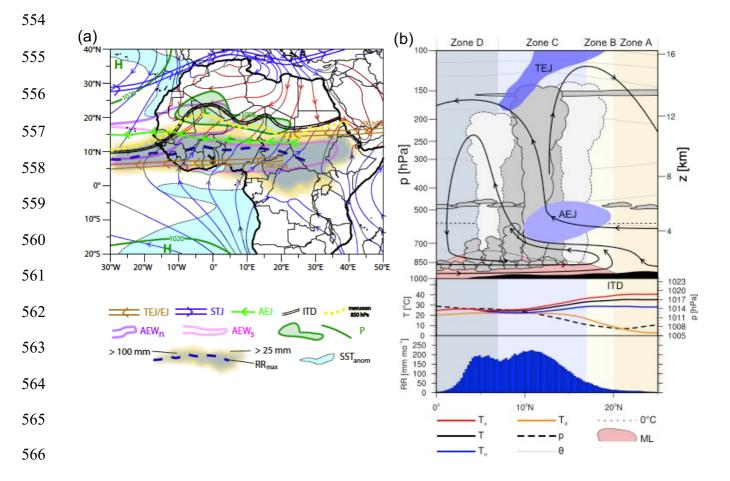


Fig. 1. The West African Monsoon (WAM) in July, depicted in (a) a map showing the major climate features, and (b) a north-south meridional cross section between 10°W and 10°E with classical weather zones A-D. Shown are positions of the intertropical discontinuity (ITD, also known as the intertropical front (ITF)), upper-level jetsteams (African Easterly Jet, AEJ), tropical easterly jet (TEJ)/ easterly jet (EJ), and subtropical jet (STJ)), the monsoon layer (ML) (as defined by westerly or positive zonal winds), streamlines, clouds, the freezing level (0°C isotherm), isentropes (theta), minimum (Tn), maximum (Tx), mean (T), and dewpoint (Td) temperatures, atmospheric pressure (p), and mean monthly rainfall totals (RR). The weather zones (A-D) denote regions of specific and very different weather across the

 $578\,$  WAM as described by Hamilton et al. in their 1945 conceptual model.

579

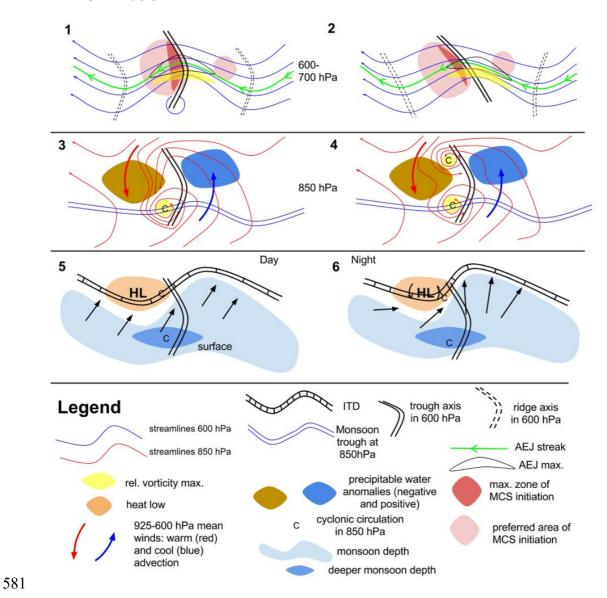
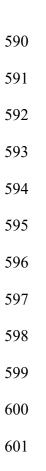


Fig. 2. Schematic of the various observable elements of an African Easterly Wave (AEW), and likely relationships between these. The left hand panels show a "normal" situation, as far as this exists, while the right hand panels show common alternatives.



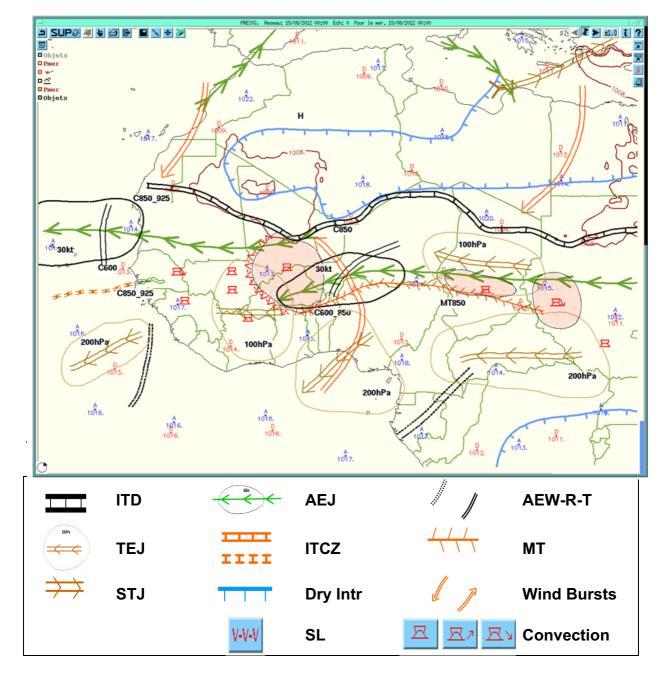


Fig. 3. An example of the West African Synthetic Analysis and Forecast (WASA/F) Map developed in AMMA in 2006, and now used operationally at ACMAD. Ten key features included in the WASA/F are: (I) Inter-tropical Discontinuity (ITD); (2) Heat Low; (3) Subtropical Jet (STJ); (4) Trough from mid-latitude; (5) Tropical Easterly Jet (TEJ); (6) African Easterly Jet (AEJ); (7) Troughs and cyclonic centres (C) associated with African Easterly Waves (AEW); (8) Midlevel dry intrusions; (9) Monsoon Trough (MT); and (10)

BAMS – Article Convective Activity - (a) Suppressed Convection, and (b) Convection: Isolated, Mesoscale Convective Systems (MCSs) (e.g. Squall Lines(SL)). The pressure levels at which varying features reside are denoted, with for example, "C600" meaning the cyclonic centre associated with an AEW at 600 hPa, and "MT850" referring to the monsoon trough at 850 hPa. 

## **TABLES**

## **TABLE 1: LIST OF CASE STUDIES**

CASE STUDY	SUMMARY	LINK	
Case study CS01:	Life cycle, structure and passage	"Case studies" Website <sup>1</sup> . See	
1-10 Aug 2012	over West Africa of a train of	also Ch. 2	
	African Easterly Waves (AEWs),		
	resulting in a breaking of the		
	African Easterly Wave (AEJ)		
Case study CS02:	Life cycle, structure and passage	"Case studies" Website.	
13-16 Aug 2012	over West Africa of a canonical	Largely used to illustrate the	
	AEW)	WASA/F method in Ch. 11	
Case study CS03:	Mid-latitude interaction case study	"Case studies" Website. See	
5-19 Oct 2012		also Ch. 2	
Case study CS04:	THORPEX-Africa case study -	"Case studies" Website	
28 Aug-3 Sept 2009	Ouagadougou flood		
Case study CS05:	Dust Storm driven by the Libya	"Case studies" Website	
15-18 Mar 2012	high pressure		
Case study CS06:	Dust case II - Azores high	"Case studies" Website	
4-7 Feb 2012	pressure		
Case study CS09:	Dakar flood and localised	See "Nowcasting" Ch. 6	
24-26 Aug 2012 convection on Guinea Coast			
Case study CS14:	Squall line triggering by a cold	Ch. 3	
27 Sept 2014	pool		

<sup>1</sup> http://www.umr-cnrm.fr/waf\_handbook\_casestudies. The case study website is open to all with English and French versions available.

Case study CS16:	AEWs at the coast - Southern	Ch.2, Section 2.2.2.3	
1-10 Sept 2014	Vortex Configuration		
Case study CS17:	AEWs at the coast -Northern	Chapter 2, Section 2.2.2.3	
21-24 July 2014	Vortex Configuration		